

Kingston

Pond

DUXBURY/KINGSTON BAY

Duxbury Duxbury Long Point

"The Nook"

South Duxbury

Duxbury Ba

Google earth

PROJECT AREA

Jones River

0

Cooks Island

Kingston Bay

STORMWATER MITIGATION

2002-2016

ATP ENVIRONMENTAL, MELROSE, MA for WATERSHED ACTION ALLIANCE MARCH 16, 2017

© 2016 Google Image © 2016 TerraMetrics

Data SIO, NOAA, U.S. Navy, NGA, GEBCO

OYSTER CAGES - DUXBURY BAY



JONES RIVER ESTUARY and BAY

ATP ENVIRONMENTAL, MELROSE, MA for WATERSHED ACTION ALLIANCE, MARCH 16, 2017

DUXBURY/KINGSTON BAY THROUGH THE YEARS

<u>PROJECT ACTIVITY:</u> <u>17 GRANTS TOTALLING \$1.65M</u>

Including: 12 Construction Projects Under CPR totalling \$1.5M

2 Studies under 604b totalling \$102,220

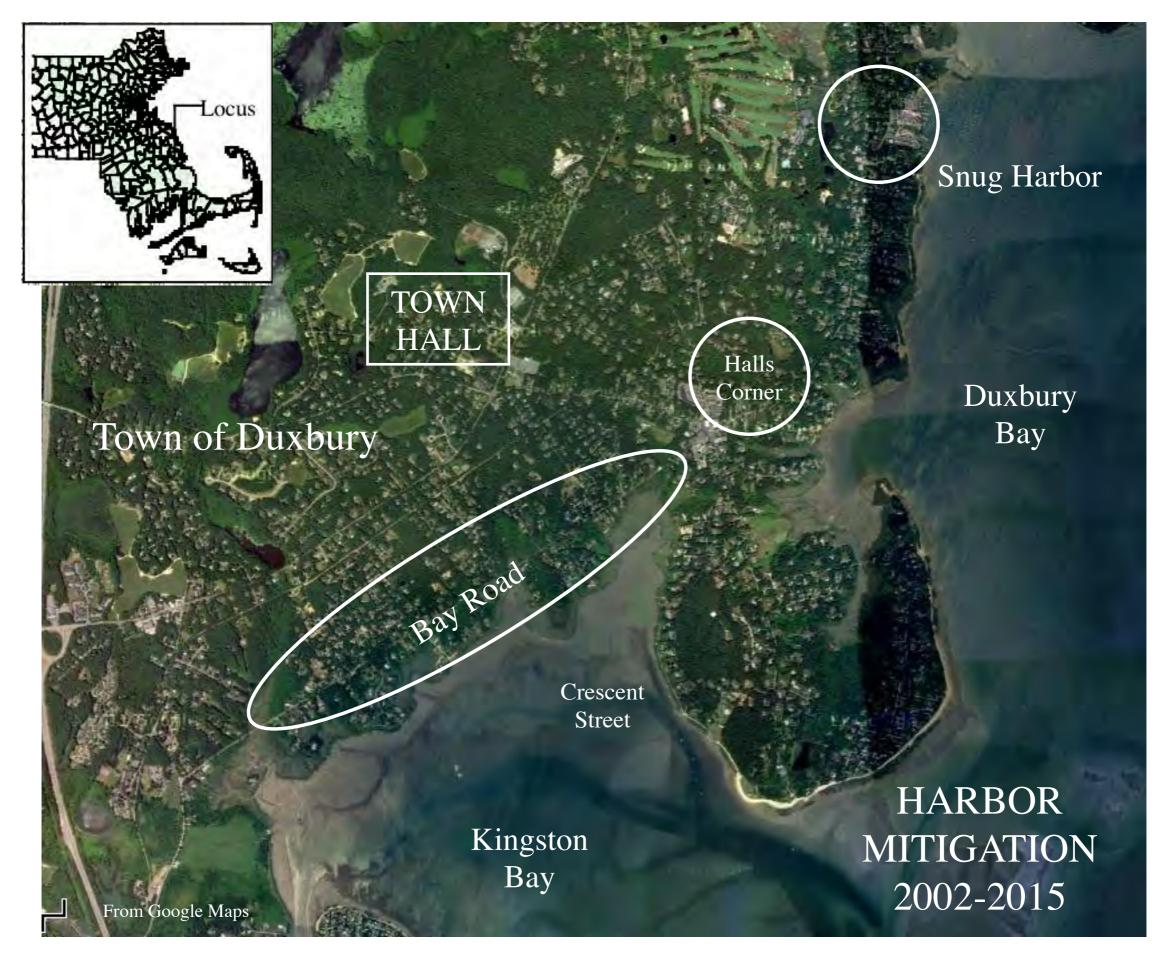
<u>1 Study under MassBays totalling \$15,000</u>

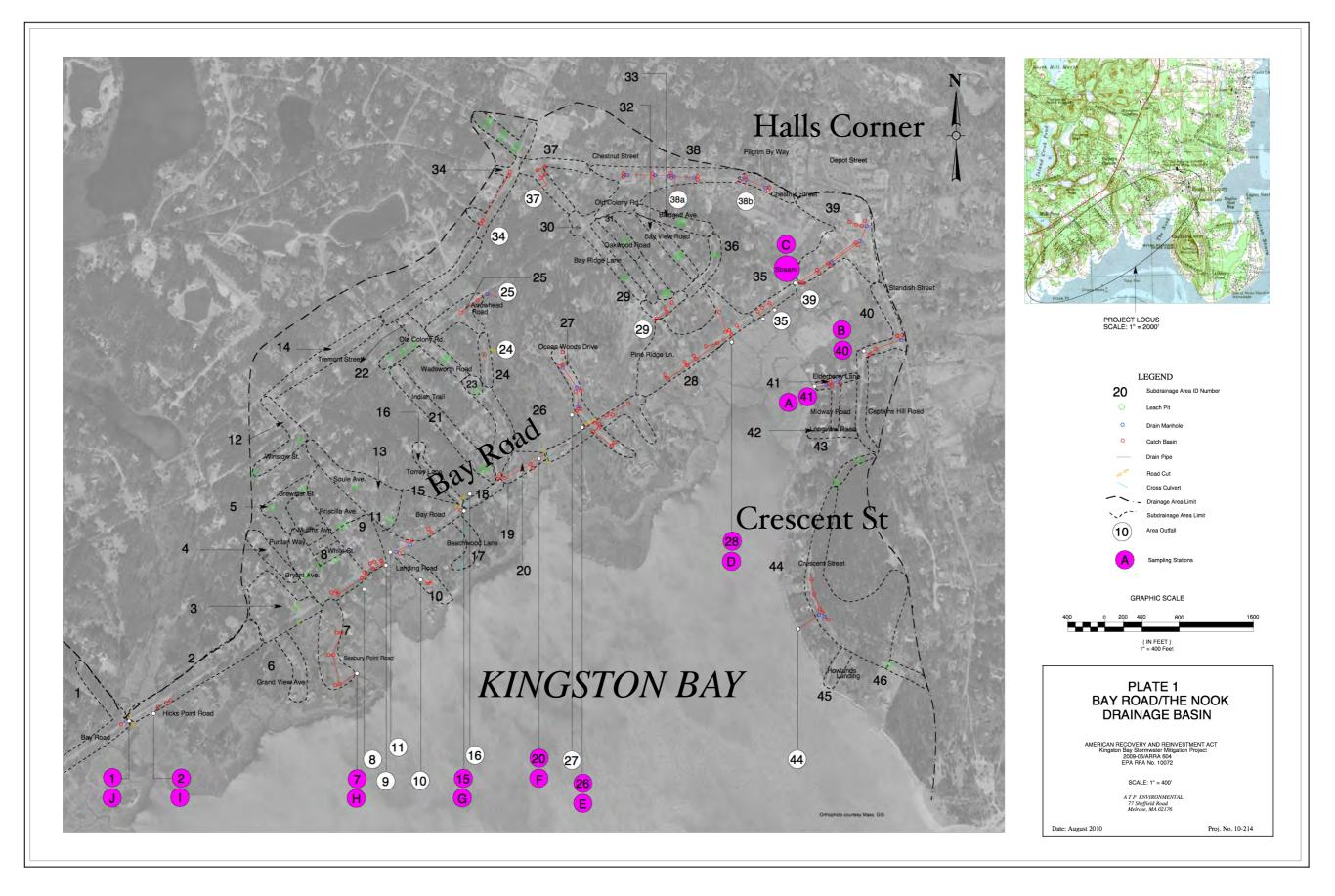
10 OUTFALLS MITIGATED

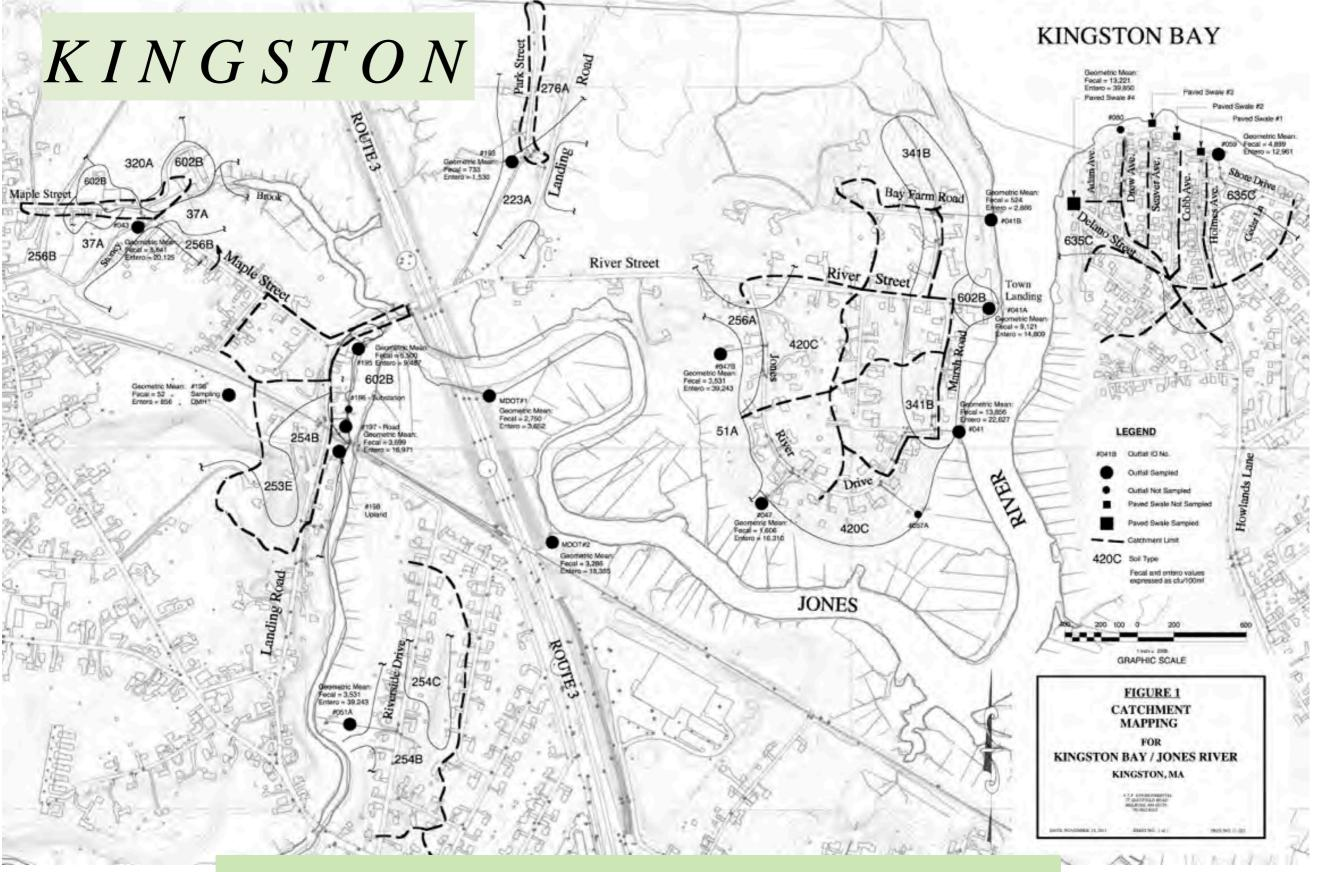
<u>YEAR</u>	<u>PROGRAM</u>	<u>GRANT</u>	<u>PROJECT ACTIVITY</u>
2002-2003	CZM Tech Asst	\$19,940	Assessment and Design at Snug Harbor
2005	CPR	\$150,542	BMPs @ 9 Locations, Snug Harbor
2006	Coastal NPS	\$21,420	Bay Road Assessment Report
2007	CPR	\$125,000	BMPs @ 7 Locations, Halls Corner, #39
2008	CPR	\$118,699	BMPs @ 3 Locations, Bay Road, #39
2009	CPR	\$114,962	BMPs @ 4 Locations, Crescent St S, #44
2010	CPR	\$124,222	BMPs @ 3 Locations, Crescent St N, #44Study/Design, 4 outfalls, Bay RoadStudy/Design, 12 outfalls, Jones River
2010-2011	604b	\$53,600	
2011 K	MassBays	\$15,000	
2012-2014 K 2012 2013 2013 K	604b CPR CPR	\$48,620 \$124,386 \$124,115 \$124,405	Study/Design, 10 outfalls, Jones River BMPs @ 3 locations, Bay Road, #28 BMPs @ 3 locations, Bay Road, #28
2013 K	CPR	\$124,495	 BMPs for 2 Outfalls, Jones River BMPs for 2 Outfalls, Jones River BMPs @ 3 Locations, 3 Outfalls 3 BMPs for 1 Outfall, Jones River 3 BMPs for 1 Outfall, Jones River
2014 K	CPR	\$116,627	
2015	CPR	\$125,000	
2015 K	CPR	\$118,300	
2016 K	CPR	\$125,000	

TOTAL: \$1,649,928 AWARDED

ATP ENVIRONMENTAL, MELROSE, MA for WATERSHED ACTION ALLIANCE, MARCH 16, 2017



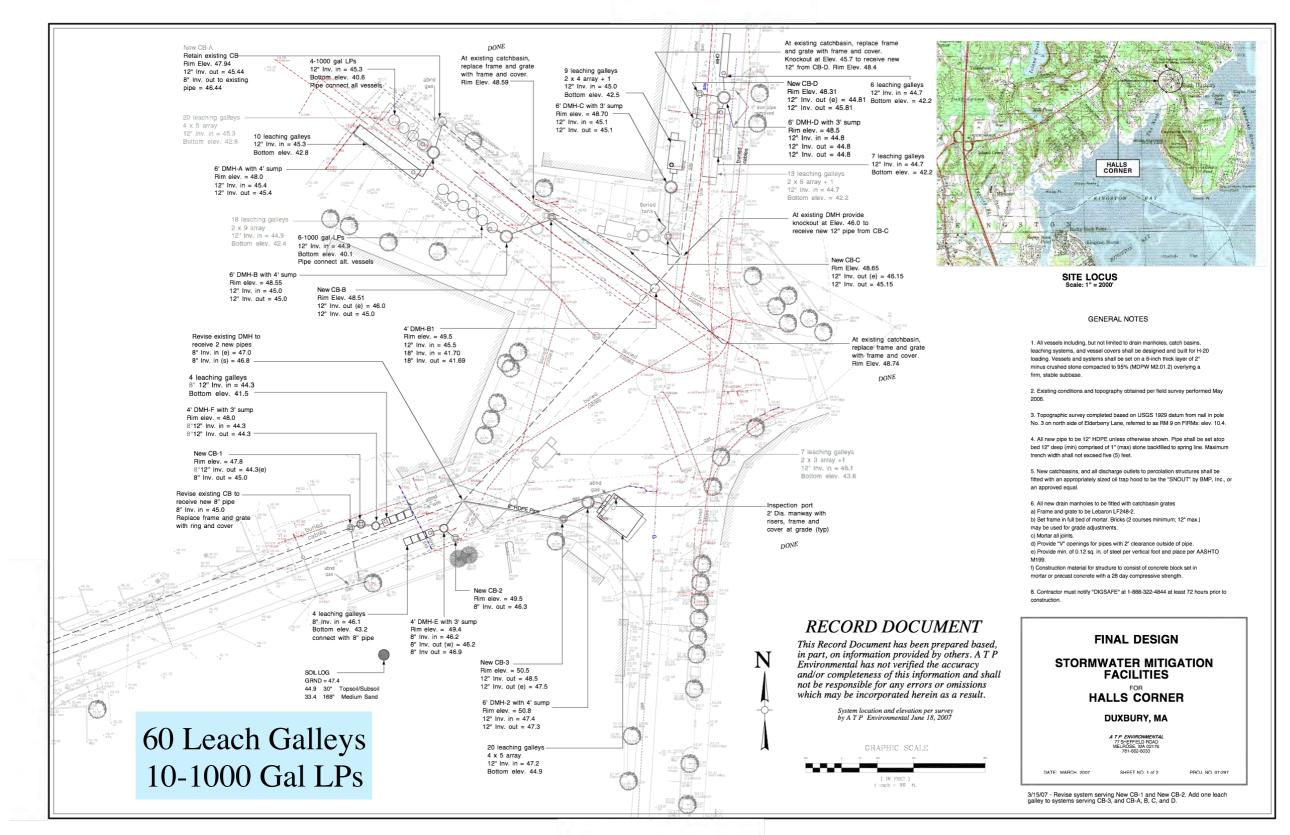




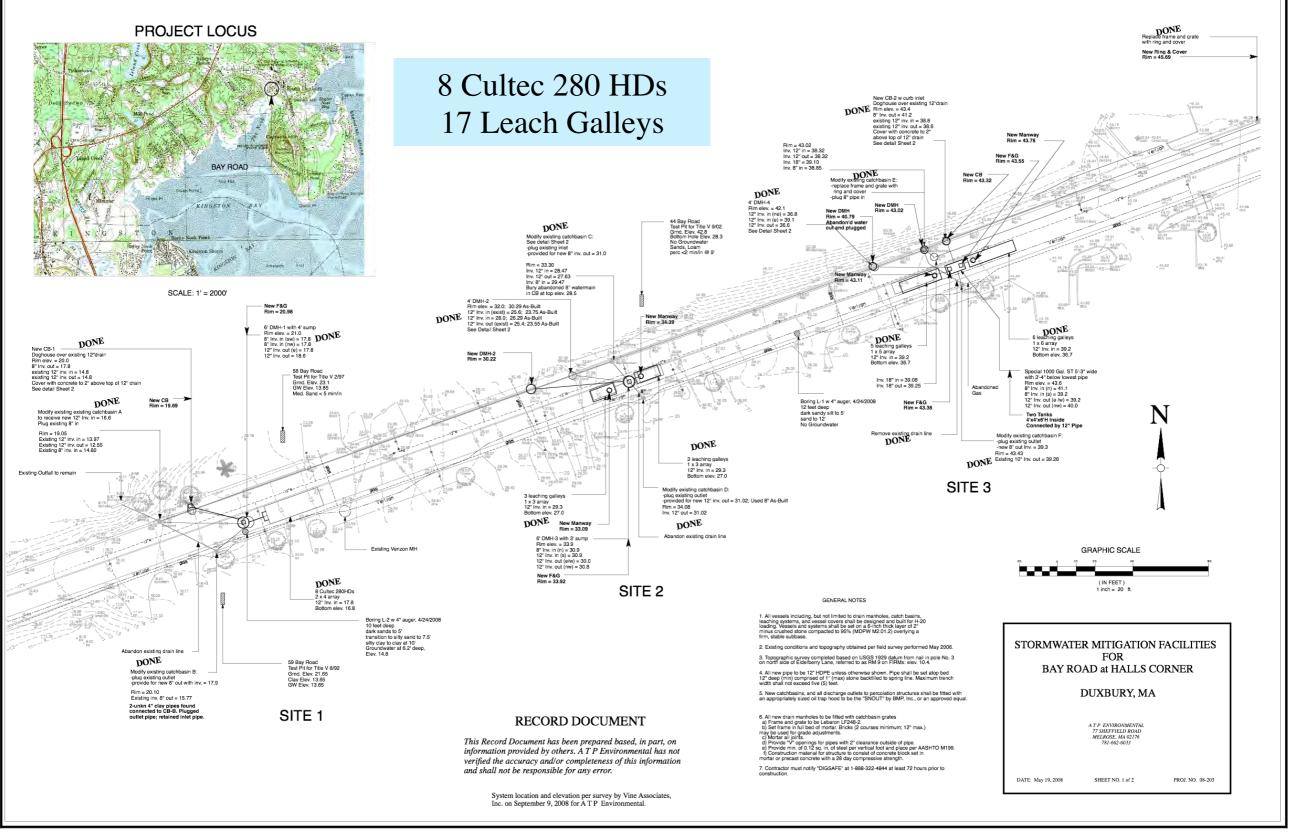
JONES RIVER CATCHMENT MAPPING MassBays Project

Matrix Analysis

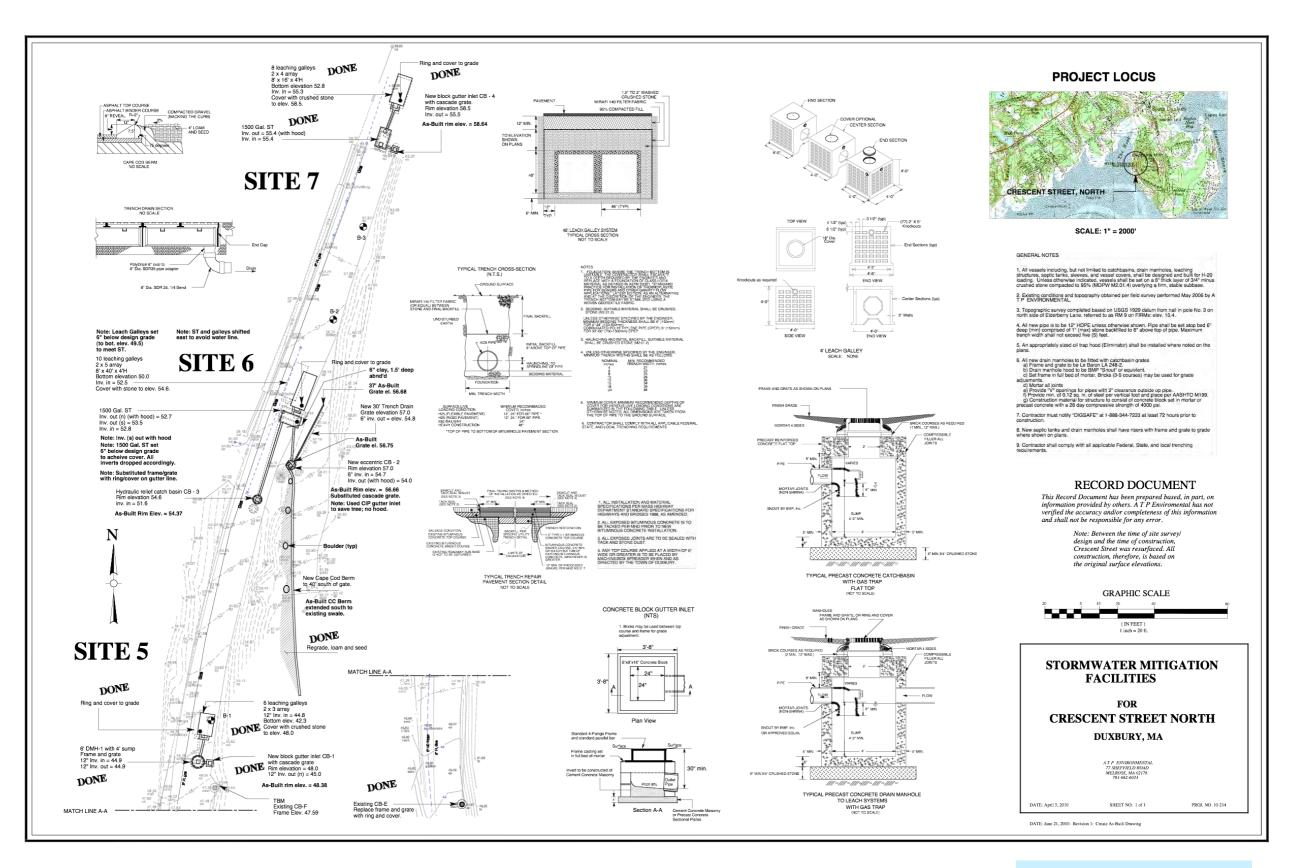
Decision Matrix									
POLLUTANT LEVEL									
Fecal Units	Entero, Units	BAY PROXIMITY	CONSTRUCT.	TOTAL	HANK	OUTFALL #			
3	3	5	3	14		#59			
4	5	5	3	17	2	P. Swale #4			
4	3	5	4	16	4	#041A			
1	1	5	4	11		#041B			
5	4	4	4	17	2	#041			
1	2	3	5	11		#047			
5	5	3	5	18	1	#047B			
5	3	2	3	13		#195			
2	4	2	2	10		#197			
1.	1*					#198			
3	3	2	3	11		#043			
1	1	2	4	8		#193			
3	5	1	5	14		#051A			



OUTFALL 39 MITIGATION, 2007 \$125,000 GRANT



OUTFALL 39 MITIGATION, 2008 \$118,699 GRANT



OUTFALL 44 MITIGATION, 2010 \$124,222 GRANT

24 Leach Galleys





New CB over Existing Drain

Bay Road CPR'08




New DMH on Existing Drain

Bay Road CPR'08



DEFLECTION WALLS





BERM CUT to ROCKY SWALE



JONES RIVER WATERSHED ASSOCIATION OUTFALL MITIGATION, 2015


\$118,300 GRANT

SEPTIC TANK w/ DEFECTION WALL. INLET SIDE

UNDER DRAIN SERVING 2' of SAND



JRWA SEPTIC TANK DISCHARGE SIDE



PRECAST LEACH CHAMBERS



CATCHBASIN APRON BMP



ELDERBERRY ROAD RAIN GARDEN

DELANO AVE PAVED SWALE MITIGATION

RAIN GARDEN #1

2013. 7.23 8:04

OVERFLOW

2013. 7.23 8:47

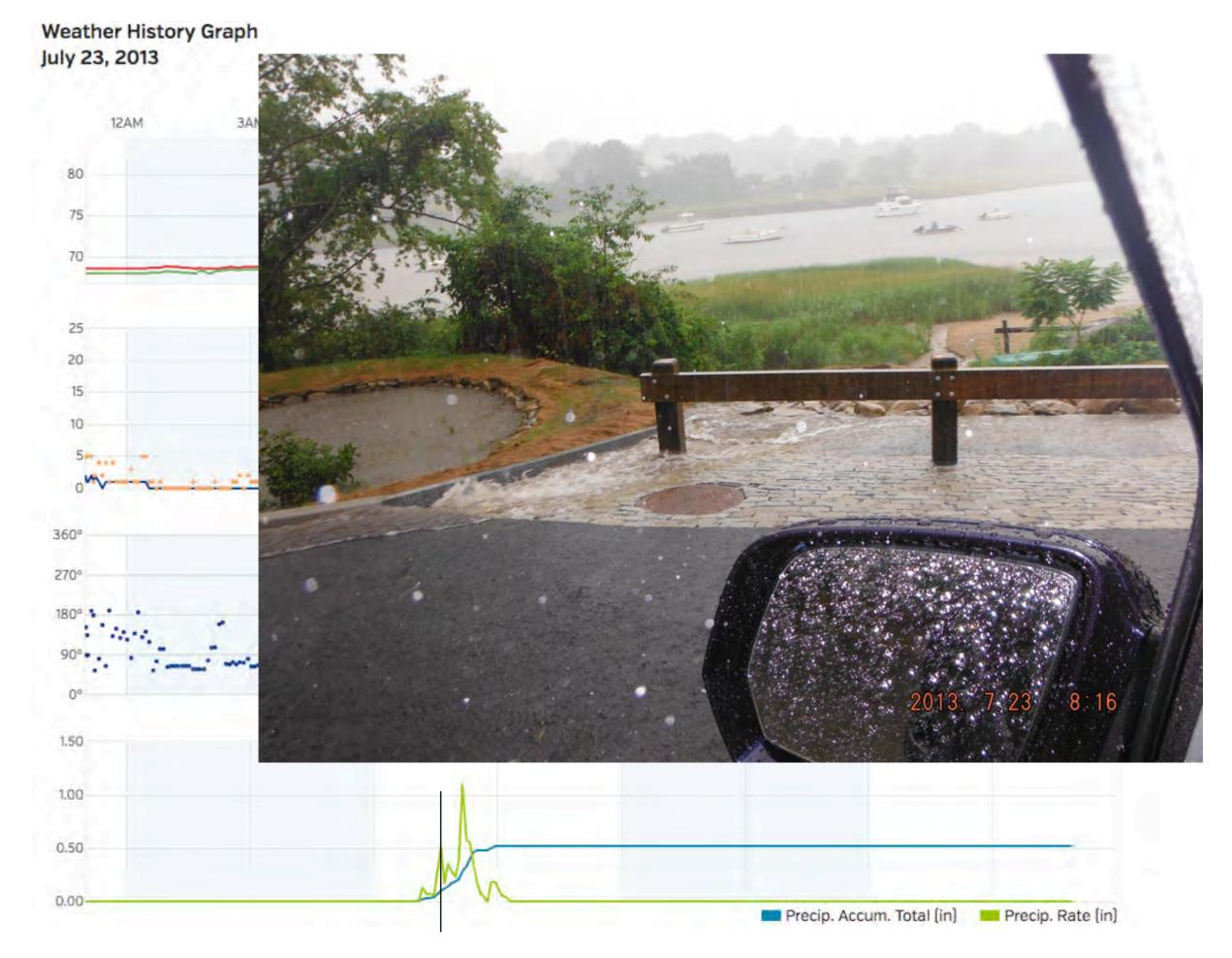
RAIN GARDEN #2

ATP ENVIRONMENTAL, MELROSE, MA for WATERSHED ACTION ALLIANCE, MARCH 16, 2012

7.23

8:46

2013.



UNIT PRICE DATA*

<u>UNIT COST PER FIRST FLUSH VOLUME (CF):</u> \$34.61 w/ \$11.72 Standard Deviation

UNIT COST PER IMPERMEABLE SURFACE AREA (SF):

\$2.87 w/ \$0.97 Standard Deviation

RATIO: DESIGN VOLUME TO FF VOLUME

33.73% w/ 7.04% Standard Deviation

RATIO: BMP FOOTPRINT TO IMPERMEABLE SURFACE AREA

1.73% w/ 0.74% Standard Deviation

*Based upon construction bid prices for nine (9) CPR-funded projects in Duxbury and Kingston completed between 2009 and 2016

DUXBURY/KINGSTON BAY STORMWATER MITIGATION 2002-2016



